# Proposal for an Integral Quality Index for Urban and Urbanized Beaches

Eduard Ariza · Jose A. Jimenez · Rafael Sarda · Miriam Villares · Josep Pinto · Rosa Fraguell · Elisabet Roca · Carolina Marti · Herminia Valdemoro · Ramon Ballester · Modest Fluvia

Received: 11 March 2009/Accepted: 11 March 2010 © Springer Science+Business Media, LLC 2010

**Abstract** A composite index, based on function analysis and including thirteen sub-indices, was developed to assess the overall quality of urban and urbanized beaches in the Mediterranean area. The aggregation of components and sub-indices was based on two questionnaires completed by beach users and experts. Applying the new Beach Quality Index (BQI) demonstrated that the quality of beaches could be improved. In general, the strongest aspects of the beaches assessed were those related to short-term user demand, and the weakest were those related to the consequences of human pressure on the area, in particular, erosion problems. The composite index is intended to be used together with Environmental Management Beach Systems (EMBs) as a hierarchical management scorecard and in monitoring programs. This new tool could also make planning more proactive by synthesizing the state of the most important beach processes.

E. Ariza (⊠) · R. Sarda Centre d'Estudis Avançats de Blanes, C Accés Cala Sant Francesc 14, Blanes 17300, Spain e-mail: edariz@fiu.edu

J. A. Jimenez · H. Valdemoro Laboratori d'Enginyeria Maritima, Universitat Politecnica de Catalunya, Barcelona, Spain

M. Villares · E. Roca Laboratori d'Estudis Socials de l'Enginyeria Civil, Universitat Politecnica de Catalunya, Barcelona, Spain

J. Pinto  $\cdot$  R. Fraguell  $\cdot$  C. Marti Laboratori d'Anàlisi i Gestió del Paisatge, Universitat de Girona, Girona, Spain

R. Ballester · M. Fluvia Departament d'Economia, Universitat de Girona, Barcelona, Spain

Published online: 10 April 2010

**Keywords** Beach management · Integral quality · Indicators · Function analysis · Multi-criteria analysis

#### Introduction

Tourism has shown a sharp increase in recent decades in many coastal areas of the world, such as the north-western Mediterranean (Sardá and Fluviá 1999). This has led to increased pressure on the main tourist asset of those areas, beaches, and threatens their use as economic, recreational, natural and aesthetic resources. These tendencies have important consequences for beach management, which is now primarily concerned with satisfying user expectations (Ariza and others 2008a). In Spain, for example, in terms of Function Analyses (De Groot and others 2002; Micallef and Williams 2003), effort of managers has focused mainly on the recreational function, and the natural and protective functions of beaches have been considered secondary (Ariza and others 2008b).

Beaches are systems that are subject to integrated and non-integrated processes. In Spain there is no specific beach policy, but the recent development of a sustainable coastal plan (Plan Director para el Desarrollo Sostenible de la Costa 2005) may be a first step for modifying current beach management practices. Some major shortcomings have been detected in the traditional legal and administrative framework used for beach management. Responsibilities, economic and personnel resources, local characteristics, local processes and stakeholder profiles have not been defined (Ariza 2007). As a consequence, beach management is essentially reactive rather than proactive (James 2000). Responding to problems is limited by the absence of medium/long-term planning. Some of the main persisting problems faced by local beach managers include the loss of sediment [which currently affects many European coastlines



(Eurosion 2004)], beach cleaning [human pressure causes litter to accumulate during the summer season (Ariza and others 2008c)] and emergency situations (beach closures are common in the north-western Mediterranean (Ariza and others 2008a]).

There is a need to apply more proactive beach management practices and new tools that take into account the physical, natural, and socio-economic characteristics of beaches. A new initiative to apply formal Environmental Management Systems for Beaches (EMSBs) was recently launched in Spain (Ariza and others 2008b). EMSBs has three main goals: commitment to environmental policy, commitment to the compliance with legal and other applicable regulations, and continuous improvement. If these goals are achieved, it is possible to create a management organization that establishes, achieves, and renews environmental goals by means of a (Plan-Do-Check-Act) PDCA approach (Deming 1986). In this framework it is necessary to develop and include monitoring tools for all important beach processes in order to ensure sustainability (Elefsiniotis and Wareham 2005).

Currently, quality issues rather than managerial systems are driving beach management. Quality is measured by means of performance standards and performance rating systems, which are reviewed in literature (Williams and Morgan 1995; Cagilaba and Rennie 2005; Ariza and others 2008b). They focus mainly on water quality monitoring, following the standards established in the EC Bathing Water Directive 76/160/EEC (CEC 1976). Although these standards could be used partially instead of EMSBs, as they set specific requirements that are also included in EMSB goals, in most cases the quality measurements do not allow variations to be quantified or changes in some beach processes to be detected (Sardá 2001), which is very crucial for improving the integrated management of coastal areas (Pickaver and others 2004).

Current performance assessment measurements may be included in EMSBs, but Ariza and others (2008b) have demonstrated that none of these covers all of the management requirements that should be taken into consideration for north-western Mediterranean beaches. In some cases, performance assessment measurements are complementary. They may be used inside EMSBs for assuring overall quality of beaches, but including them may lead to inefficient management effort and organizational problems. It seems more suitable to use a single management tool that synthesizes all the criteria needed, allowing beach processes to be monitored separately and integral quality to be quantified periodically.

The main aim of this article is to develop a new Beach Quality Index (BQI) that can be used within EMSBs as a guidence and control system, with the final goal of guaranteeing beach quality. Due to the different functions of beach environments, it is very important to create a new tool based on function analysis that allows one to present complex information in a clear and simple manner, and capture relevant beach aspects. It may be very useful to solve problems detected in Mediterranean beaches: erosion/sediment management, lack of a unified management organization and beach closures. BQI may also help to detect legal problems, achieve steady improvement or reduce/prevent environmental impacts. The index was designed to help manage the beaches along the northeastern Mediterranean coast of Spain, and was applied to six beaches in this area as an example. However, it can be adapted to other environments by readjusting the coefficients.

# The Beach Quality Index

General Approach

As they are complex systems, beach environments carry out different and independent functions according to the characteristics of their processes. These functions were therefore included in the BQI. The integral quality of beaches can be ensured by assessing and controlling three of them: the Recreational Function, the Natural Function, and the Protective Function. In relation to these, three components were created: the Recreational Function Index (RFI), the Natural Function Index (NFI) and the Protective Function Index (PFI) (Ariza and others 2008b). For each component, a set of sub-indices was also defined to allow the services evaluated in each function to be correctly monitored. The structure of the BQI, including components and sub-indices, establishes groups of related items, the absence of which has traditionally been a flaw of performance and rating systems (Micallef and Williams 2004).

All beaches cannot be managed in the same way, and quality must be a function of the kind of beach under consideration. Therefore, we classified the beaches in the study area into two different types: urban beaches or urbanized beaches. Each of these has its particular weighting scores, which regulate the importance of the components and sub-indices. Urban beaches were considered to be those located in the main town center (urbanization in those areas is highly dense, and main land use type is urban). Urbanized beaches were those located in residential areas on the outskirts of a town (urbanization exists but is not as intense as in urban beaches and there is a balance of urbanized and natural land use types) (Ariza and others 2008a). There are also differences in the characteristics of the natural community (more developed in urbanized beaches), the problems caused by storms (urban beaches are usually more exposed) and profile of users



(users have different priorities), means of transportation (an important percentage of users go on foot to urban beaches) and patterns of usage (stays in urban beaches are shorter) (See Roca and Villares 2008; Sardá and Fluvià 1999). Natural beaches have not been considered in this study.

The frequency and season of measurement for each subindex are defined and explained below. In some cases measures were taken weekly (microbiological water quality, environmental quality, and activities) and in others every three years (quality of surrounding areas), but most of them fall between these two extremes.

## Main Components

The three components were designed to aggregate subindices that aggregate individual indicators. The individual indicators were extracted from several published documents that contain expert opinions on beach quality assessment (Breton and others 1996; Morgan and others 1996; Leatherman 1997; Morgan 1999a, b; Nelson and others 2000; Buceta 2000; Brown and McLachlan 2002; Yepes 2002; Yepes and Cardona 2000; Jiménez and others 2002; Diputació de Barcelona 2003a, b; Diputació de Barcelona 2005a, b; Universidad de Cantabria 2002; Valdemoro 2005) and on beach management issues in the studied area. To allow the BQI to be used inside EMSBs, nine individual sub-indices were considered for constructing the RFI, three for constructing the NFI, and only one for calculating the PFI. Each component makes a contribution to the final BOI, so they can be used separately to define specific programs, goals and objectives within the EMSB (see Table 1):

# Aggregation and Weighting

Literature on aggregation methods was revised (Nardo and others 2005). All additive aggregation, geometric aggregation and non-compensatory multi-criteria analysis methods were considered. The linear combination (the most widespread summation of weighted and normalized data), see below, as well as a multi-criteria method were chosen as aggregation methods into the BQI. Other additive methods (calculation of the ranking of different subindices or the number of indicators above or below a give benchmark) were considered, but they were discarded due to the fact that absolute and interval level information were lost in the process. Geometric aggregation was also discarded because the method did not allow integral assessment to be made when individual sub-indices had 0 values. The combination of both chosen methods allows assessing marginal contributions when using lineal aggregation without losing absolute information and at the same time avoiding the problem of compensability.

Global beach quality has been established as an addition of different partial qualities, with different importance regulated by weighting. For that reason, the choice of the coefficients of each of the components and sub-indices was extremely important.

Three coefficients (p) were selected for components and 11 for sub-indices (t and u), see formulas below. The coefficients for the components adjust the importance of the three analyzed functions in the analyzed beach typologies: urban and urbanized. The t and u coefficients adjust the importance of the sub-indices for each component. The sum of all coefficients is equal to 1.

The final construction of the BQI, for the first aggregation method used (linear aggregation), is shown below, including each component, sub-index and the partial scores from 0 (worst situation) to 1 (best situation).

$$\begin{split} BQI &= p_1(RFI) + p_2(NFI) + p_3(PFI) \\ RFI &= \alpha \big[ t_1(IC) + t_2(IEQ) + t_3(ISerF) + t_4(IAct) \\ &\quad + t_5(IAcPar) + t_6(IComf) + t_7(IS) + t_8(IBS) \big] \\ NFI &= u_1(IN) + u_2(IWSP) + u_3(IPQ) \\ PFI &= IPP \end{split}$$

The weighting procedure was very important for assuring the validity and representativeness of the index. Two approaches were used. In the first one, the responses of 16 experts were obtained from a questionnaire. Experts were chosen for their knowledge and experience in the beaches of the area, as well as their involvement in the different aspects of beach quality (Table 2). In the second approach. the weightings of the sub-indices of the recreational function were based on beach user questionnaires distributed at the beaches in the study area. We obtained 113 valid questionnaires from users of urbanized beaches and 131 from urban beaches. The questionnaires assessed the variables covered by the index (Roca and Villares 2008). Average responses from experts were used as coefficients for all the three components and those sub-indices that needed technical knowledge to evaluate their importance (u and IBS). The results of the user questionnaires were used for establishing coefficients of the sub-indices related to user recreation (crowding, environmental quality, services and facilities, activities, access and parking, comfort and quality of surrounding area). The user questionnaire results were also used for checking parameters included in the BQI by experts. The T-test for dependent samples was used for establishing the weights of the sub-indices in the Recreation Function Index. This method has been used previously to construct other composite indicators (Nardo and others 2005).

The information compiled by the BQI must also be presented disaggregated by components and/or sub-indices. The final results can be considered as a potential



Table 1 Structure of the Beach Quality Index

Company   Pettal Indices   Confusion and Confusion								
re Macroeloogical Water   Conference and Sequence care   Conference and According to Consultation of Conference and According to Conference of Conferen	Comp	Partial indices	Des	Imp	S/R	FM	НА	OR-SC
Except Crowding Measure of quality of sea Considering optimum and control beaches)   Considering optimum and control beaches the state of the acadesic and byte of the control of the co	RFI Monitors processes related to the	α: Microbiological Water Quality	Provides criteria for evaluating Coliforms and Streptococcus	Detection of organic pollution (mandatory)	EC Dir 1976/160/EC	8	*	Ufc/100 ml (100–20,000)
Fig. Environmental   Ingegrated measure of the asoftenic Monition seatheric and hygicanic carbon mental and hygicanic environmental   Ingentual for users)   Caulan Water Agency   W   Y	recreational experience of users	IC: Beach Crowding	Measure of quality of use considering optimum and crowdedness thresholds	Detection of overuse (very common in tourist beaches)	MOP 1970 PAP 1997	S	<b>*</b>	m²/user (0-16)
Decitive and Evaluation of II comportant in tourist beaches   Decitive and the types and the types   Decitive and parking beaches   Decitive and parking between of accessibility to accessibility accessibility accessibility accessibility to accessibility to accessibility to accessibility accessibility accessibility accessibility accessibility accessibility accessibility accessibility of accessibility accessibility accessibility accessibility accessibility accessibility accessibility of accessibility access		IEQ: Environmental Quality	Integrated measure of the aesthetic and hygienic environmental quality	Monitors aesthetic and hygienic environmental quality (very important for users)	Catalan Water Agency	≽	<b>*</b>	Qualitative scale 1–5
Act: Activities   Evaluates amonying and other types   Corp. Industrial   Act: Activities   Confidencial activities   Co		ISerF: Services and Facilities	Evaluation of 11 components. Differences for urban and urbanized beaches	Monitor adequate provision of services and facilities (very important in tourist beaches)	Yepes 2002	S	<b>X</b>	m and presence (distance between facilities; existence of facilities)
IAcPar: Access and parking   Measure of accessibility to according to the beach and parking according to according to according to according to according to a structure and climatic conditions according to questionnaires)   IConff. Conffort Quality   Evaluation of appears of the beach Amonior comfort (very important according to questionnaires)   IS: Surrounding Area   Evaluates landscape and aesthetic configuration according to questionnaires   IBS: Beach Safety   Integrated measure of the safety   Provides a measure of safety   Barcelona and rescue services   Assess quality of the natural   Monitor quality of the typical and rescue services   Assess quality of the natural   Monitor quality of the typical   Assess quality of the beach   Assess quality of the path   Assess quality of the beach   Assess quality of the path   Assess quality of the beach   Assess quality of the path   Assess quality of the path   Assess quality of the path   Assess quality of the beach   Assess quality of the path   Assess quality of th		IAct: Activities	Evaluates annoying and other types of undesirable behaviour	Detection bothering activities (very important in tourist beaches)	I	≽	<b>*</b>	Presence (existence of activities)
Comf. Confort Quality   Evaluation of aspects of the beach that affect users' experience: 8 factors		IAcPar: Access and parking	Measure of accessibility to surrounding areas, signposting, access to the beach and parking and transportation	Assessment of accessibility (very important according to questionnaires)	Shores Act 22/88 Yepes 2002	S	<b>&gt;</b> -	m, presence and quality (distance; existence; state)
IS: Surrounding Area   Evaluates landscape and aesthetic coastal landscape   Coastal		IComf: Comfort Quality	Evaluation of aspects of the beach structure and climatic conditions that affect users' experience: 8 factors	Monitor comfort (very important according to questionnaires)	Buceta 2000	N/S	Y/N	m, degrees, quality, cm, degrees Celsius and % (distance: slope intensity, height; temperature; weather conditions)
IBS: Beach Safety Integrated measure of the safety and rescue services according to questionnaire of beach experient by systems in the wind-controlled aderact experient single beach experient and development of the beach advance officient and development of the babitat)  IWSP: Water-Sand Monitors effects of pollution events Pollution on different natural communities on different natural communities properties of beaches (grain size, surface and wave regime)  IPQ: Physical Quality Represents the effect of human changes in physical coastal areas)  Represents the importance of Monitor vulnerability of coastal frequent severe damage in many coastal areas)		IS: Surrounding Area Quality	Evaluates landscape and aesthetic quality	Monitor increasingly degraded coastal landscape	ı	3 years	Y	% (artificial land use surface)
IN: Natural Conditions Assess quality of the natural systems in the wind-controlled systems in the wind-controlled systems in the wind-controlled activities (vegetation representation, surface coefficient and development of the habitat)  IWSP: Water–Sand Monitors effects of pollution events Pollution on different natural communities Monitor changes in physical Quality Represents the effect of human quality by human activities properties of beaches (grain size, surface and wave regime)  IPP: Protection Represents the importance of Monitor vulnerability of coastal Larson and Krauss S Y % % beaches in protecting coastal facilities (very important due to leading features in the study area many coastal areas)		IBS: Beach Safety	Integrated measure of the safety and rescue services	Provides a measure of safety conditions (very important according to questionnaire of beach experts)	Beach Safety Plan of Barcelona	S	<b>≻</b>	Presence (existence of safety elements)
IWSP: Water—Sand Pollution       Monitors effects of pollution events       Monitor frequent pollution events       —       S       Y       N         Pollution       on different natural communities       Monitor changes in physical changes in physical changes on the physical properties of beaches (grain size, surface and wave regime)       Monitor vulnerability of coastal Larson and Krauss       Y       %         IPP: Protection       Represents the importance of beaches in protecting coastal       Amonitor vulnerability of coastal frequent severe damage in frequent severe damage in many coastal areas)       Y       Y       %	NFI Monitors processes related to beach bio- physical condition	IN: Natural Conditions	Assess quality of the natural systems in the wind-controlled upper part of the beach (vegetation representation, surface coefficient and development of the habitat)	Monitor quality of the typical natural community very degraded in many beaches	1	2 years	¥	% and quality scale (number of species; vegetated surface; dune system development)
IPQ: Physical Quality       Represents the effect of human changes on the physical changes on the physical properties of beaches (grain size, surface and wave regime)       Monitor vulnerability of coastal       Larson and Krauss       Y         IPP: Protection       Represents the importance of beaches in protecting coastal       Monitor vulnerability of coastal       Larson and Krauss       S       Y         IPP: Protection       Represents the importance of beaches in protecting coastal       facilities (very important due to l989 features in the study area many coastal areas)       S       Y		IWSP: Water-Sand Pollution	Monitors effects of pollution events on different natural communities	Monitor frequent pollution events	I	S	Y	Number of events (pollution episodes)
IPP: Protection       Represents the importance of beaches in protecting coastal       Monitor vulnerability of coastal       Larson and Krauss       S       Y         of       features in the study area       frequent severe damage in many coastal areas)		IPQ: Physical Quality	Represents the effect of human changes on the physical properties of beaches (grain size, surface and wave regime)	Monitor changes in physical quality by human activities	1	S	<b>&gt;</b>	% (affected surface)
	PFI Monitors gains and losses of sediments in relation to protection of coastal facilities	IPP: Protection	Represents the importance of beaches in protecting coastal features in the study area	Monitor vulnerability of coastal facilities (very important due to frequent severe damage in many coastal areas)	Larson and Krauss 1989	S	>-	% (length of beach protected)

Comp Components, Des Description, Imp Importance, S/R Source/Reference; FM Frequency of Measurement (Weekly, Seasonally, Yearly), HA Human Activity (Yes, No), OR-SC Original scale of measurement



Table 2 P-coefficients, t-coefficients and u-coefficients obtained after consulting 16 coastal management experts as well as beach users through questionnaires

	Urban beaches		Urbanized beaches	
	Average value	SD	Average value	SD
p-coefficients				
Recreational function (RFI)	p1A = 0.600	0.140	p1B = 0.400	0.120
Natural function (NFI)	p2A = 0.100	0.080	p2B = 0.300	0.110
Protective function (PFI)	p3A = 0.300	0.130	p3B = 0.300	0.140
t-coefficients				
Crowding (IC)	t1 = 0.080	0.020	t1 = 0.12	0.029
Environmental Quality (IEQ)	t2 = 0.220	0.034	t2 = 0.20	0.029
Services and Facilities (ISerF)	t3 = 0.080	0.002	t3 = 0.06	0.020
Activities (IAcT)	t4 = 0.120	0.033	t4 = 0.12	0.029
Access and Parking (IAcPar)	t5 = 0.080	0.003	t5 = 0.08	0.002
Comfort (IComf)	t6 = 0.120	0.032	t6 = 0.12	0.029
Quality of Surrounding Area (IS)	t7 = 0.120	0.027	t7 = 0.12	0.027
Beach Safety (IBS)	t8 = 0.180	0.110	t8 = 0.18	0.100
u-coefficients				
Natural Conditions (IN)	u1 = 0.150	0.140	u1 = 0.200	0.090
Water-Sand Pollution (IWSP)	u2 = 0.500	0.210	u2 = 0.500	0.190
Physical Quality (IPQ)	u3 = 0.350	0.140	u3 = 0.300	0.160

management scorecard that can be used to analyze the information from individual components as separate blocks.

#### Partial Indices

The Microbiological Water Quality index (α) provides criteria for evaluating the established requirements of the EC Directive 1976/160/EC (CEC 1976) on the quality of bathing waters, recently repealed by 2006/7/EC (European Parliament and the Council 2006). As the latest directive has not vet been transposed to Spanish legislation, for the purposes of this article we consider the principles included in Directive 1976/160/EC, which were incorporated into the Catalan legislation by the Catalan Water Agency (ACA). The values in Table 3 will have to be modified when the new requirements established in Directive 2006/7/EC come into force. The index varied between 0 and 1 depending on the total or partial fulfillment of the proposed limits of these directives. In situations in which the mandatory values were not obtained, the assigned score was 0. The least favorable of the three established values was used in the index. In our study case, the final results were obtained by calculating weekly averages during the entire season.

Scores based on water quality measurements are not distinctive of the quality of the beaches in many areas of the north-western Mediterranean. Sewage treatment and regulation of discharges mean that the requirements established in 76/160/EC are generally not violated. Water

Table 3 Microbiological water quality assessment

	TC	FC	FS	α value
Very good	≤500	≤100	≤100	1
Good	$\leq$ 2.000	≤500	≤500	0.8
Moderate	≤10.000	$\leq$ 2.000	$\leq$ 2.000	0.5
Deficient	≤100.000	$\leq$ 20.000	$\leq$ 20.000	0
Bad	>100.000	>20.000	>20.000	0

The table is based on the requirements outlined in Directive 76/160/EC and the classification criteria established by the Catalan Water Agency (ACA). Values are expressed in ufc/100 ml

TC Total Coliforms, FC Faecal Coliforms, FS Faecal Streptococcus

quality fails to fulfill the established regulations at only a very few beaches. For this reason, in the Beach Quality Index (BQI), water quality is considered an eliminative factor (it functions as a coefficient that may neutralize all other scores, but fulfilling it does not contribute to the final score). This sub-index is regulated legally and for this reason its assessment is clearly defined and carried out by the regional administration.

The Beach Crowding Index (IC) considers beach use patterns. Increases in tourist use and possible overcrowding problems were considered to be important factors for assessing the recreational function of beach environments (Ariza and others 2008b). We considered two threshold values for crowdedness based on crowding measures defined in the literature (MOP 1970; PAP 1997): 4 m²/user and 8 m²/user for urban and urbanized beaches,



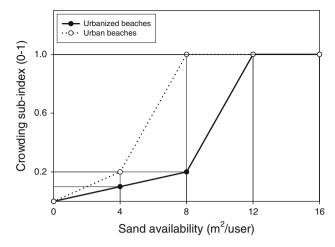
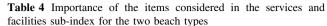


Fig. 1 Values of the crowding sub-index. Standards of crowding and optimal values are defined for the two types of beaches assessed

respectively. We also defined optimal situations in which sand availability is greater than 8 m²/user for urban beaches and 12 m²/user for urbanized beaches. We defined a crowding score of 0.2 (based on a Delphi approach among experts), to indicate the point at which overcrowding occurs (scores lower than this value indicate excessive use of the beach). A score of 1 indicates optimal conditions (Fig. 1). In our study case, in order to calculate the subindex we used the highest beach use values obtained during the bathing season (May–September). This sub-index has to be calculated every year.

The Environmental Quality Index (IEQ) provides an integrated measure of the aesthetic and hygienic environmental quality of beaches, which is very important for beach users (Morgan and others 1996; Leatherman 1997). In Catalonia, the Agència Catalana de l'Aigua (the public organization with responsibilities in water and beach issues in the autonomic community) is currently carrying out visual assessment programs of water and sand quality that rate the conditions of a beach between 1 (bad) and 5 (excellent). The water quality parameters analyzed are color, transparency, solid human waste, plant waste, marine plant waste, foam, tar, odor, oil, and the presence of jellyfish. The sand quality parameters analyzed are beach user waste, human waste, plant waste, marine plant waste, tar and the presence of jellyfish. In our study, we averaged the global quality values obtained in these monitoring programs for water and sand quality during the bathing season and normalized the values to a range between 0 and 1. The ACA carried out visual assessments of the beaches twice a week during the bathing season, so we were also able to obtain this information at weekly intervals. The presence of a rainwater outfall on the beach incurred a penalization of 0.20 points in the final score and each beach closure due to pollution during the assessed bathing season



Services/facilities	Urban beaches	Urbanized beaches
Beach guarding	Basic	Important
Showers and feet washers	Basic	Basic
Umbrellas and hammocks	Important	Important
Bins	Basic	Basic
Facilities for children	Important	No
Restaurant/bars and kiosks	Basic	Important
Facilities for handicapped people	Basic	Important
Telephone	Important	Important
Information	Basic	Important
Sanitary facilities	Basic	Basic
Sports facilities	Important	No

All basic services should be present in both urban and urbanized beaches (if not, the score is 0)

incurred a penalization of 0.25 points (also based on a Delphi approach).

The indicators, the metrics, and the importance of the items included in the Services and Facilities Index (ISerF) were determined from standards available in the Shores Law 22/88, in quality requirements previously established for Spanish beaches (Yepes 2002) and the results of the beach user questionnaires. We decided upon 11 indicators to be assessed in this partial index (Tables 4, 5). After checking available studies and results from user questionnaires, the group of experts decided that the ISerF items should not be considered equally important in the two beach types and were classified as basic, important and not considered for urban and urbanized beaches. The importance assigned to the items defined their score. This index must be assessed at the beginning of each bathing season.

The Activities Index (IAcT) was developed to include the detected presence of annoying and other types of undesirable behavior. Sports outside specific areas, the presence of pets, fishing during bathing hours, and sailing activities in bathing areas were considered to have a negative impact on the enjoyment of most beach users (these activities are prohibited in the study area, although, according to local managers, present in some beaches of the catalan coast). As these activities were thought to be detrimental to beach quality, each activity detected reduced the final score by 0.2 points from an initial score of 1 (based on the results of a Delphi approach). In our study, this sub-index was measured once a week during the bathing season.

The Access and Parking Index (IAcPar) provides a measure of the accessibility to the beaches and is an important factor for users in their choice of beach (according also to responses to beach user questionnaires). It consists of three indicators: access to the beach



Table 5 Expert criteria for scoring the items considered for the services and facilities sub-index

	Good	Regular	Bad
Beach guarding	Permanent	Punctual	Nonexistent
Showers and feet washers	Showers/feet washers separated <150 m	Showers/feet washers separated between 150 and 250 m	Showers/feet washers separated ≥250 m
Umbrellas and hammocks	Maximum occupied surface <30% of beach surface	Maximum occupied surface between 30% and 50% of beach surface	Maximum occupied surface >50% of beach surface
Bins	Bins separated <50 m (with support and hermetic closing) Segregated waste disposal on the beach	Bins separated by between 50 m and 100 m	Bins separated >100 m
Facilities for children	Existing	Nonexistent	
Restaurant/bars and kiosks	Seasonal facilities in the DPMT separated by at least by 200 m. They should be well maintained and with minimal impacts	Seasonal facilities in the DPMT	Permanent facilities in the DPMT or no facilities
Facilities for handicapped people	At least 1 accessible point	Adapted accesses	No adapted accesses or accessible points
Telephone	No further than 150 m from any point of the beach	Between 150–300 m from any point of the beach	Further than 300 m from any point of the beach
Information	Existing	Non existent	
Sanitary facilities	Facilities separated by a maximum of 300 m	Facilities separated by between 300 and 500 m	Facilities separated by more than 500 m
Sports facilities	Existing	Non existent	

For basic services, the regular score is 0.056 for urban beaches and 0.075 for the urbanized ones. The good score is 0.073 for urban beaches and 0.064 for the urbanized ones. For Important services, possible scores are 0.025 for the regular category and 0.050 for the good one

surroundings and signposting (IAcces), access to the beach itself (IAcState), and the availability of parking and other available transport means (ITrans). This sub-index is measured at the beginning of the summer season and the score lasts for the whole season. The score (14 points as a maximum score) is calculated based on expert judgment criteria shown in Table 6 (obtained from the Shores Act 22/88 and Yepes 2002). The final value was then normalized to a range between 0 and 1.

The Comfort Index (IComf) includes the aspects of the beach structure and climatic conditions that affect users' recreational experience. Based on surveys carried out at different beaches (Morgan and others 1996; Buceta 2000), eight comfort indicators were included in this sub-index (Table 7). The water temperature measure and the percentage of sunny days were averaged from weekly measurements during the bathing season. In order to score the comfort indicators, the criteria considered were modified from those created for the CEDEX Index (Buceta 2000) after beach properties and user opinions about the beaches' geomorphologic characteristics had been analyzed. The presence of abrasive material (shell material and rough sediments that bother user when getting into the water) has been included in the IComf because it may be an important problem. This sub-index (8 points as a maximum score) is calculated at the beginning of the bathing season for morphological characteristics or whenever any of the parameters are known to have changed, and weekly for climatic factors. The final value was also normalized to a range between 0 and 1.

The Quality of Surrounding Area Index (IS) was designed as the average of two different indicators: the landscape indicator (IL) and the aesthetic indicator (IA) (Table 8). The landscape indicator consists of three different indicators of equal weight: the percentage of impervious surface in the hinterland (a band of 500 m around the beach, based on the area of influence defined in the Shores Act 22/88), the percentage of coastal defense works against beach length, and the percentage of the water table enclosed by harbor and/or marina developments in a band of 200 m offshore from the emerged beach (defined by a Delphi approach).

The aesthetic indicator (IS) was scored by calculating the percentage of the impervious land use in the viewshed of the beach (the viewshed is the portion of a surface that is visible from a given point on or above it) (Table 8). Photographs taken from the beaches were used for the analysis. Both indicators should be calculated every three years. The total mean percentage was normalized to a range between 0 and 1. Importance of landscape for beach users was also reflected in the beach user questionnaires.



Table 6 Expert criteria for scoring the items considered for the access and parking sub-index

1 0		1 6			
Beach surroundings (IAcces)	Good	Regular	Bad		
Accessibility	Well asphalted (2 points)	Asphalted with irregularities (1 point)	Not asphalted (0 points)		
Signposting	Signposting further than 200 (2 points)	0 m Signposting within 200 m (1 point)	No Signposting (0 points)		
Accesses (IAcState)	Good	Regular	Bad		
Distance between parking and beach	<200 m (1 points)	Between 200 and 300 m (0.5 points)	≥300 m (0 points)		
Distance between pedestrian accesses	<50 m (1 points)	Between 50 and 100 m (0.5 points)	≥100 m (0 points)		
State of accesses	Easy and safe (1 points)	Safe but not easy (0.5 points)	Not safe, not easy (0 points)		
Distance between traffic accesses	<500 m (1 points)	$\geq$ 500 m (0 points)	≥500 m (0 points)		
	<100 m (urban beaches)	≥100 m (urban beaches	s)		
Distance between footbridges	In urbanized beaches at main a	nain accesses (1 points) In urbanized beaches not at main accesses (0 p			
Transportation (ITrans)	Good		Bad		
Parking	Existing (4 points)		Nonexistent (0 points)		
Transportation					
Public transportation	Existing (0.5 points)		Nonexistent (0 points)		
Parking for bicycles	Existing (0.5 points)		Nonexistent (0 points)		

Distance less than 200 m between parking and beach was considered good based on literature revised. Beach users prefer short distances and scenery is not really affected by parking proximity

Table 7 Expert criteria for scoring the items considered in comfort sub-index

Beach factors	Good	Moderate	Bad
Width	20–35 m	15-20 m or 35-50 m	<15 m and ≥50 m
Slope of dry area	0–4°	4–6°	Above 6°
Slope of wet area	1-5°	0–1° or 5–8°	Above 8°
Obstacles	No obstacles	Obstacles present in less than 15% of the shoreline	Obstacles present in more than 15% of the shoreline
Step	Step <10 cm	Between 10 and 20 cm	Step ≥20 cm
Abrasive material	Without or disperse abrasive material	Significant accumulation that does not obstruct entering and exiting the water along 75% of the shoreline	Accumulations that obstruct entering and exiting the water in more than 25% of the shoreline
Water temperature	23–27°	21–23° or 27–29°	<21° or ≥29°
% of sunny days	From 0 (no sunny days)	to 1 (all days are sunny)	

Each of the eight items scores 1 point (good), 0.5 (moderate) or 0 (bad)

The Beach Safety Index (IBS) provides an integrated measure of the safety and rescue services provided at a particular beach. Both urban and urbanized beaches were considered to have identical requirements for this particular sub-index. The Spanish regulation establishes responsibilities for local authorities but it does not define the mandatory standards in terms of personnel and facilities that should be provided. In the present sub-index, we followed the requirements established in the Beach Safety Plan of Barcelona (Diputació de Barcelona 2003a). Twelve indicators were reviewed and selected as evaluation criteria: facilities, transport material, communication material, rescue material,

sanitary material, emergency warning, buoying, signposting of dangerous areas and activities, risk assessment of each beach, preventive plan, accident indicators and absence of wave regime risk. The final score (normalized to the interval between 0 and 1) was achieved by adding the number of fulfilled criteria and dividing this number by the total number of criteria. The sub-index should be measured every year at the beginning of the bathing season. Beach Safety has also been included in beach management tools designed for other coastal areas (Leatherman 1997; Morgan 1999a).

The Natural Conditions Index (IN) was designed to assess the quality of the natural systems present in the



**Table 8** Criteria used for assessing the quality of surroundings area sub-index

Aspect	Measurement		
Landscape index (IL)			
Impervious space (Is)	Impervious Area/500 m Buffer A	Area	
Beach coastal defence works	Beach coastal defence works/Be	ach total length	
Surface of port in the maritime hinterland (Ispm)	Surface of water table closed by harbour development total surface in a 200 m buffer in the maritime are		
Aesthetic index (IA)			
Impervious land use in the view shed basin (Ia)	<5% Impervious	0	
	5–20% impervious	0.33	
	20-60% impervious	0.66	
	>60% impervious	1	

wind-controlled upper part of the beach (Brown and McLachlan 2002). It consists of three different indicators: the vegetation representation coefficient (Cr), the surface coefficient (Cs) and the development of the habitat coefficient (Cd). The representation coefficient provides the percentage of beach plant species found on a particular beach with respect to a catalogue of 30 characteristic species that can be found in the local area. The surface coefficient measures the total vegetated area with respect to the area behind the storm drift line, which is the wind-controlled part of the beach. Finally, the habitat coefficient provides a measure of the state of the dune belt based on expert visual evaluation in four categories:

- Beaches cleaned with heavy mechanical devices: no development or very low development.
- Beaches with vegetated sand alongside promenades, other artificial structures or rocks at the edge of the beach
- 3. Beaches with patches of incipient dunes.
- 4. Beaches with a dune belt.

This sub-index is initially calculated as IN = log [Cr\*Cs\*Cd] and the score is then scaled from 0 (IN = 0) to 1 (IN = 4.6 is the maximum possible value). The index has been designed to detect small changes occurring in urban and urbanized beaches that occur in the North-Western Mediterranean coast. The goal of the sub-index is to reflect poor quality of highly used beaches, and this method is a way to penalize very low scores. It has to be measured every 2 years.

The Water–Sand Pollution Index (IWSP) was included to monitor pollution events that can often cause beach closures in the area (Ariza and others 2008a). Pollution events were considered when a particular beach had to be closed completely or when bathing had to be prohibited due to a particular pollution episode during the bathing season. A quarter of a point was subtracted from an initial score of 1 for each total or partial closure (also as a result of the Delphi approach). This sub-index should be modified as soon as ecological indicators for assessing water masses

required in the Water Framework Directive 2000/60/EC (European Parliament and the Council 2001) are ready to be used. The IWSP has to be measured every year at the end of the season.

The Physical Quality Index (IPQ) represents the effect of human changes on the physical properties of beaches. Some of these changes have a strong influence on the ecological community of the beach (McLachlan 1996). The sub-index was designed to quantify changes in grain size (Igr), beach area (Ibs) and wave regime (Iwr) as a result of human activity during the last 10 years. Nourishment (supplying sediments of different characteristics from the original type) and engineering works (stopping the pass of sediments and water flow) are the main reasons for those changes. The sub-index does not consider whether natural conditions (i.e. grain size) are good or bad for beach users. Changes of those conditions are the negative quality aspect. For that reason, the sub-index records variations from the original condition of the beach. The observed alteration is described as moderate or severe for the three selected indicators; it is considered moderate when it affects less than 30% of the beach area and severe in all other cases. A score of 0 was awarded in the case of severe alterations, 0.5 for moderate alterations and 1 for cases in which no alterations were observed (those values were defined by the group of experts). The final sub-index calculated as an average value of these three indicators can be calculated at the beginning of the bathing season or whenever there is human activity that potentially affects physical quality.

The Protection Index (IPP), which represents the importance of beaches in protecting coastal features in the study area, has been defined in previous studies (Valdemoro and Jiménez 2006). In the BQI structure the Protection Index consists of a single sub-index that measures a beach's capacity to dissipate wave energy and prevent damage to promenades and maritime facilities. The indicators included are: (i) the effective beach width (EBW), which is the distance between existing infrastructures and the shoreline; (ii) the storm reach (SR), which is the beach



width potentially eroded by a storm of a given return period; and (iii) the minimum beach width (MBW), which is the minimum width an operative beach is required to have for protection purposes (i.e. for beach infrastructures to be protected from storm impacts). This index must be defined by managers and based on scientific knowledge. In this study, the SR was estimated for the study area as 13 m (for the effect of a storm with a return period of 10 years, and using the Sbeach model (Larson and Krauss 1989) and the MBW was set at 13 m. This sub-index should be measured every year at the end of the season.

$$IPP1 = EBW/(SR + MBW)$$
  
 $IPP = L(IPP1 > 1)/Ltotal$ 

where IPP1 Partial Protection index (for a particular point of the beach); IPP Partial Protection index (for the whole beach); L(IPP1 > 1) The total beach length in which the value of IPP1 is 1 or higher; *Ltotal* Total length of the beach

# Application of the BQI to Beaches in the Selva Marítima Area of the Costa Brava (North-Western Mediterranean)

**BOI** Assessment Area

The BQI was applied to six beaches on the Catalan coast in north-eastern Spain (Fig. 2): Malgrat Nord in the Maresme

Fig. 2 Beaches assessed by the Beach Quality Index

coastal region, and S'Abanell Nord, Treumal-Sta. Cristina, Lloret Centre, Canyelles, and Tossa-Mar Menuda in the La Selva coastal region. The area is characterized by abrupt forms and the coastline has an irregular profile (small pocket beaches and cliffs are abundant). Tourism and construction are the main socioeconomic activities in the area. The landscape has been transformed during the last 50 years and the surface area has increased remarkably (Martí 2005). These beaches are composed of sediments from nearby mountains. There is no longitudinal transport of sediments between beaches in the area, as the headlands act as barriers that block the passage of sediments. Wave patterns affecting the area mainly follow an E-SSW direction. Storms coming in from the east and south occur during the year and frequently cause damage to facilities in the back beach area (Ajuntament de Lloret de Mar 2002).

By performing a GIS and cluster analysis (using Primer 5 software package) of the main land use types (urban, urbanized and natural) in the coastal hinterland (500 m-wide strip), we were able to group the beaches into two general categories: urban and urbanized (the main features and views of the selected beaches are shown in Table 9 and Fig. 2). The classification of beaches determines the weighting of components and sub-indices.

The sub-indices were measured during the summer seasons of 2005 (beach crowding and environmental quality) and 2006 (the remaining sub-indices). There were no substantial changes in the most important beach factors

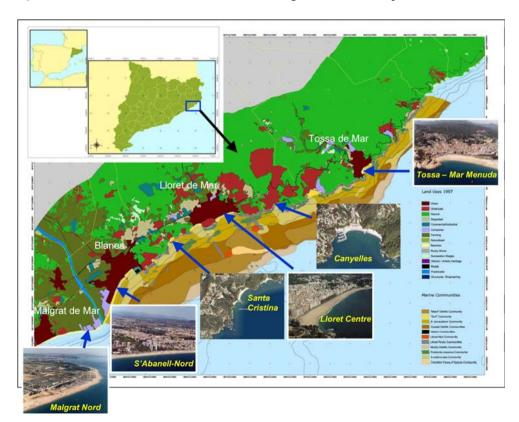




Table 9 The main characteristics of the beaches where the Beach Quality Index was applied and results of the components and the BQI obtained for them

Beach		Type	Exposure	Length	Width	RFI	NFI	PFI	Global score
Platja Malgrat Nord	Mal	Urbanized	High	2500	63.5	0.53	0.80	0.50	0.60
Platja S'Abanell Nord	S'Ab	Urban	High	1500	35	0.73	0.92	0.48	0.67
Platja Treumal-Sta. Cristina	T-SC	Urbanized	Moderate	446	31–40	0.63	0.91	1	0.82
Platja de Lloret Centre	LLo	Urban	High	1300	49	0.68	0.87	0.61	0.68
Platja de Canyelles	Cany	Urbanized	Moderate	400	35	0.60	0.88	0.83	0.75
Platja Tossa-Mar Menuda	T-MM	Urban	High	530	70–30	0.69	0.91	1	0.81

0.2

0.0

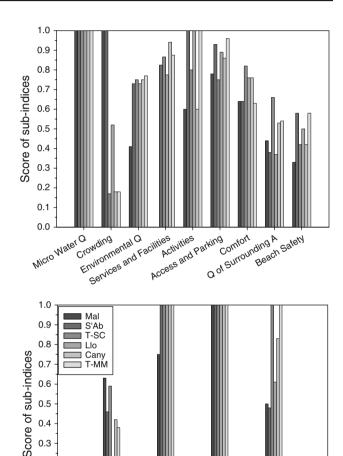
Natural Conditions

during the period between the two measurements at any of the studied beaches, so it can be reasonably assumed that the conditions were essentially the same for all beaches.

# Components, BQI Results and Discussion

The results show that three sub-indices have very high quality levels at all the studied beaches (microbiological water quality, water-sand pollution and physical quality). Water quality, according to standards defined in Directive 1976/160/EC, is very good at all studied beaches due to sewage treatment processes applied in the last few decades (unpublished data). This situation is very common on Spanish beaches, especially those used for recreation (Fig. 3). The Water-Sand pollution sub-index score was also high. Only Malgrat Nord beach was closed due to water quality problems during the summer of 2006. No pollution episodes were recorded at any of the other beaches during this period. In the case of the Physical quality, no changes in grain size or shape, wave regime or beach area due to human activity were detected at the six studied beaches.

Although the previous sub-indices showed similarities, some differences were found in the scores of the other indices, and also in some of the sub-indices included in the Recreational Function Index (crowding, activities, quality of surrounding area, and beach safety) (Fig. 3). Daily beach use at the peak of the summer season was high for both urban and urbanized beaches (Roca and others 2008). The only beaches at which crowding was not observed were the larger ones of Malgrat Nord and S'Abanell Nord. Few disturbing activities (presence of pets and recreational fishing) were detected for the studied beaches, and the lowest scores were recorded at Malgrat Nord and Canyelles. Other differences were found in the Quality of Surrounding Area score. S'Abanell Nord and Lloret Centre beaches showed the greatest transformation of the surrounding area. The highest aesthetic quality was recorded for the urbanized beaches of Sta. Cristina and Canyelles, although no beaches obtained a very high score (Fig. 3). Although some safety services are available at the studied beaches, they do not meet the general safety standards



Water-Sand Pollution Natural and Protective Function sub-indices

Physical Quality

Protection

Fig. 3 Results of the sub-indices obtained for the analyzed beaches of la Selva (Malgrat Nord, S'Abanell Nord, Treumal-Sta. Cristina, Lloret Centre, Canyelles and Tossa-Mar Menuda)

established for beaches in the Barcelona area. The lowest level of services was recorded at Malgrat Nord.

The Natural Conditions is the sub-index of the Natural Function Index with the most different scores, although



none of the beaches obtained a high score. Results were higher for the urbanized beaches than for the urban ones. The highest scores were obtained at Malgrat Nord and Treumal-Sta. Cristina (0.63 and 0.59). The highest score for urban beaches was recorded at S'Abanell Nord (0.46) and the lowest score was recorded at Lloret Centre (0.14).

Variations were also found in the Protection sub-index used for assessing the Protective Function Index. The lowest score for the protection sub-index was recorded at S'Abanell Nord. Low scores are associated with exposure to wave energy. The highest scores were obtained at Canyelles, Sta. Cristina and Gran de Tossa-Mar Menuda, which are more sheltered beaches.

All obtained values could be used to determine future beach quality improvement plans, and efforts should focus on all of the weaknesses detected (scores are low in key sub-indices). In order to prevent the emergence of irreversible processes, it is important to adopt measures such as controlling beach use, transforming the surrounding areas and monitoring the evolution of the natural community. Beach safety and the protection sub-index should be treated as priorities in order to guarantee a pleasant leisure experience for users and protect facilities against potential damage caused by wave energy. Therefore, plans should be developed that include coordinated participation of different stakeholders with responsibilities for these processes. Beach management planning could also be included in the local Agenda 21 of the municipalities. The sub-index scores may help to make the management process more socially transparent (Barragán 2003). Most variables included in the BQI may be clearly managed. However, some items considered in the comfort index cannot (water temperature or percentage of sunny days). Those are aspects important for the comfort of users and for recreation. Although managers cannot establish measures to modify them, we think that they should be included in the BOI.

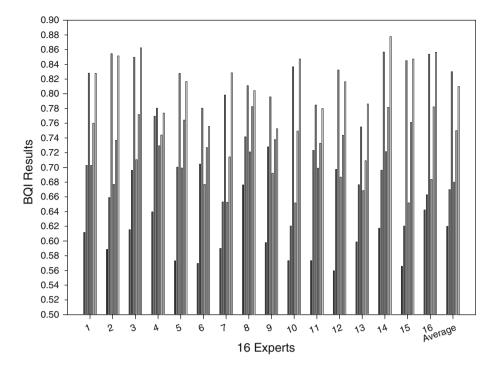
To apply effective management practices, scale issues should be clearly defined when the BQI is used (Micallef and Williams 2002). It is important to understand the possible evolution of beach quality during both the bathing season and other periods of the year if the BQI is to be integrated into EMSBs. Beach management should be carried out throughout the year, although goals and priorities vary according to the season (Valdemoro and Jiménez 2006). Some of the sub-indices considered in this study may remain constant during the bathing season (services and facilities, access and parking, quality of surrounding area, beach safety, natural conditions and physical quality) while others may vary (microbiological water quality, crowding, environmental quality, activities, comfort, water-sand pollution, and protection). During the season, variability in the components and BQI score is produced by the second group of sub-indices. For those that may change during bathing season, frequency of measurement has been adapted (such as width, slope and pollution events). It should be detailed for each sub-index in the protocol of operational control of EMSBs (Lamprecht 1997). The protocol should also define events that would require exceptional measurements of the indices. In some cases, sub-indices are very sensitive to environmental changes. In the case of the Protection sub-index, for example, S'Abanell Nord beach obtained a score of 0.48 in 2006. In 2007, the capacity to protect the beach was greatly reduced and the score, if it had been measured, would have been very differed.

We aggregated the results of the different sub-indices into two types of composite indicators: function indicators and the overall BQI score (Table 9). The lowest score for the recreational function component was recorded for the Malgrat Nord beach. The scores for the urbanized beaches were lower than those for the urban beaches. The scores for the Natural Function Index were very high for all studied beaches, although the results for the natural conditions subindex were low or moderate. This is mainly due to the values obtained for water-sand pollution and physical quality, which were very high for all beaches. The lowest score was again recorded at Malgrat Nord, due to a pollution episode during the summer of 2006. The scores for the protective function index depend on the degree of exposure. This is very high at Sta. Cristina, Canyelles and Gran de Tossa-Mar Menuda and moderate at Malgrat Nord, S'Abanell Nord and Lloret Centre. The BOI scores were either good or very good for all of the studied beaches: the lowest score was recorded at Malgrat Nord, the results for S'Abanell Nord and Lloret Centre were similar, and the highest scores were recorded at Treumal-Sta. Cristina and Gran de Tossa-Mar Menuda, followed by Canvelles. It has been detected an important association between beach length and BQI. The lower the length, the higher the BQI. This association has also been found for the three components (Recreational, Natural and Protection). Many subindices included in the Recreational Function Index also obtained lower scores in longer beaches. This fact probably has to do with the difficulty of providing services and facilities for the whole area when beaches are extensive, as well as the stronger effect of wave regime on more open beaches (those longer). The latter reason also provides an explanation for the results found for the Protection Function Index. Natural communities and landscape are also more degraded in longer beaches due to the fact that they have traditionally suffered a stronger pressure from human activities.

The effect of the variability of the weighting process on the final score of the index was also analyzed (Saisana and others 2005). BQI scores were calculated using the



Fig. 4 BQI scores of the six beaches calculated using the weights assigned by the 16 consulted experts



different weights assigned by every expert and the mean value was compared to them (Fig. 4). Standard deviation for the six beaches were:  $\pm 0.03$  for Malgrat Nord,  $\pm 0.04$  for S'Abanell Nord,  $\pm 0.03$  for Treumal-Sta. Cristina,  $\pm 0.02$  for Lloret,  $\pm 0.02$  for Canyelles and  $\pm 0.04$  for Tossa-Mar Menuda. Moderate standard deviation values in weights (Table 2) led to moderate variability in the BQI results for the different experts consulted (Fig. 4).

Robustness studies of the composite indicators have identified certain weaknesses in construction processes (Munda and Nardo 2003). The two most important problems are preferential independence and compensability. As a result, we used a second aggregation method (non-compensatory multi-criteria approach) (OECD 2008) to produce three different rankings of the studied beaches. The urban and urbanized beaches were ordered separately according to the quality levels measured. The ranking of the urbanized beaches from the highest quality to the lowest includes Sta. Cristina, Canyelles, and Malgrat Nord. The ranking of the urban beaches includes Tossa/MarMenuda, Lloret Centre and S'Abanell Nord. We also produced a third ranking which included all beaches. The ranking included Tossa-Mar Menuda, Sta. Cristina, Lloret Centre, Canyelles, Malgrat Nord and S'Abanell Nord. The rankings were compared with the final results obtained using the linear aggregation all of the scores for the sub-indices. The results were the same for both methods in the first two analyses, but some differences were observed in the results for the final method. The ranking obtained using the scores of the quantified sub-indices included Sta. Cristina, TossaMar Menuda, Canyelles, Lloret Centre, S'Abanell Nord and Malgrat Nord.

In relation to the aggregation of the scores of the components and sub-indices, some considerations must be taken into account. When the BQI is applied to benchmark beaches, the sub-indices must be used carefully and without global aggregation. The linear aggregated values of the different Beach Quality Index components should be used for guidance purposes only and should always be considered together with the disaggregated analysis and ranking analysis. Moreover, aggregated values should be used with further research on the assessment of the relationship among sub-indices and the measurement of a single construct (Marull and others 2004; Saisana and Tarantola 2002). The sample of beaches considered in our study was small. Interpretation of results (particularly linear aggregated) and application of measures of management should be done with precaution, and always considering the latest available studies.

We did not incorporate managerial aspects in the BQI. These are the main requirements of EMSBs (compliance with existing legislation, specific emergency plans, proactive planning and the allocation of resources and responsibilities) and must be assumed by beach management organizations, independently of the monitoring function provided by the BQI (although legal requirements are included in the BQI through derived quality criteria). If BQI is not used inside EMSBs, some managerial aspects or proactive planning may not be implemented. However, if EMSBs are used without the BQI or another equivalent



beach management tool, it becomes more difficult to detect legal problems, achieve steady improvement or reduce/ prevent environmental impacts. BQI sub-indices allow complex information to be presented clearly and simply (Jiménez and Van Koningsveld 2002). Using the BQI may help to solve problems detected in the study area, which include erosion/sediment management, lack of a unified management organization and beach closures (Ariza and others 2008a).

For example, according to the EMSB scheme (Ariza and others 2008b), at the Sta Cristina-Treumal beach, the environmental policy should consider reducing beach use, controlling annoying activities, and guaranteeing good accessibility and safety services. Commitment to preserving the current quality of the surrounding area and natural conditions should also be included. The significant environmental aspects may be defined based on the lowest scores obtained, the importance assigned by experts/users and the need to maintain the quality of the beach's landscape and natural conditions. As well as considering the defined significant environmental aspects, the program could also analyze ecosystem services and define the economic balance of the beach. Other periodic aspects that could be improved are cleaning services to prevent the accumulation of litter, controlling the entire beach area that has facilities, and installing parking areas for bicycles and litterbins with hermetic seals. The operational control procedure should also include a detailed protocol for measuring partial indices.

Using the BQI inside EMSB managerial schemes should ensure ongoing improvement in beach quality practices. The BQI could be used to clearly identify environmental aspects that need to be improved or to monitor existing management programs. Of the beaches evaluated in this study, only Lloret Centre has taken a step towards carrying out EMSBs: it uses the "Q for Quality" system and is currently being audited to obtain the ISO 14001 and EMAS certifications. EMSBs could allow permanent planning to be developed, as was established for Spain in the revoked Shores Law of 1969 (Yepes 2002), rather than the seasonal beach management practices that are currently in use.

Finally, the adaptation of the BQI for the measurement of beach quality of other coastal areas would require some adjustments. In the US for example, the microbiological water quality index should be based on requirements established in the Beaches Environmental Assessment and Coastal Health Act of 2000 (Congress of the United States of America 2000), instead of those of the 76/160/EC. Access and parking index, due to legal requirements that allow beaches to be private properties, should value more intensively adequate disposition of public accesses. In beach with very well developed dune systems, the natural conditions index should be adapted by removing the log

function out of the sub-index. Other sub-indices, such as services and facilities, beach safety and water—sand pollution index should be modified taking into account technical and legal requirements of established for specific sites. In other coastal areas, where no alternative criteria for assessing BQI indices have been defined, the use of criteria described in this article is recommended.

# **Conclusions**

The BQI is a new beach management tool intended to be used with Environmental Management Systems for Beaches (EMSBs), as a hierarchical management scorecard and in monitoring procedures. By including beach functions in the index, it has been possible to use the BQI to identify and achieve more specific goals. Function analysis may allow different factors of beach quality to be quantified at the same time or in different periods of the year (management objectives are not the same in winter as they are in spring or summer). The structure of the BQI makes it easier to detect strong and weak areas than when other established beach management tools are used. This has been a problem with the beach management tools used traditionally (Micallef and Williams 2004).

By applying the BQI to the study area, we demonstrated that the quality of urban and urbanized beaches on the Costa Brava was good for certain criteria and bad for others. In general, the main strengths of the studied beaches were related to satisfying short-term user requirements (water quality, environmental quality, services and facilities, activities, comfort, and the absence of water/sand pollution). The only exception was beach safety, which is demanded by users, but insufficient resources are available to ensure it on the studied beaches. In contrast, the weaknesses identified were associated with areas affected by strong human pressure (beach crowding and the protection of coastal facilities at some beaches, quality of surrounding areas, and natural conditions). Human pressure in the area is strong and affects other aspects of beaches such as aesthetic quality.

This new tool will allow local managers to monitor and control important beach processes and will help them in the decision taking processes. The use of the sub-indices will also be important in order to achieve more transparent practices of management and learn and adapt to the very changing beach environments.

Acknowledgments This study was carried out within the framework of the MeVaPlaya and DEFCON projects, funded by the Spanish Ministry of Education and Science under contracts REN2003-09029-C03-MAR and CGL2006-13953-C04 respectively. First author was supported by a pre-doctoral I3P fellowship from the Spanish Research Council (CSIC) and, second author would like to



thank the Autonomous Government of Catalonia for its support through the University Research Promotion Award for Young Researchers. The authors wish to thank experts and users for answering the expert and user questionnaires and the staff of the Catalan Water Agency (ACA) for providing water quality and environmental quality data. The assistance received from safety officials, rescue services and beach management in the municipalities of Malgrat, Blanes, Lloret de Mar and Tossa de Mar was very important to the development of this study.

### References

- Ajuntament de Lloret de Mar (2002) Estudio del basculamiento en las playas de Gran de Lloret y Fenals. Informe Laboratori d'Enginyeria Marítima. Universitat Politècnica de Catalunya. Report
- Ariza E (2007) A system of integral quality indicators as a tool for beach management. Ph. D. Thesis. Universitat Politècnica de Catalunya, Barcelona, 186 pp
- Ariza E, Jiménez JA, Sardá R (2008a) A critical assessment of beach management on the Catalan Coast. Ocean and Coastal Management 51:141–160
- Ariza E, Sardá R, Jiménez JA, Mora J, Ávila C (2008b) Beyond performance assessment measurements for beach management: application to Spanish Mediterranean beaches. Coastal Management 36:47–66
- Ariza E, Jiménez JA, Sardá R (2008c) Seasonal evolution of beach waste and litter during bathing season on the Catalan coast. Waste Management 28:2604–2613
- Barragán JM (2003) Coastal management in Spain (1975–2000). Journal of Coastal Research 19:314–325
- Breton F, Clapés J, Marquès A, Priestley GK (1996) The recreational use of beaches and consequences for the development of new trends in management: the case of the beaches of the metropolitan region of Barcelona\* (Catalonia, Spain). Ocean and Coastal Management 32:154–180
- Brown AC, McLachlan A (2002) Sandy shore ecosystems, the threats facing them: some predictions for the year 2025. Environmental Conservation 29(1):62–77
- Buceta JL (2000) Jornada sobre Índices de Calidad de Playas. Dirección General de Costas, Report
- Cagilaba V, Rennie HG (2005) Literature review of Beach awards and rating systems. Department of Geography and Environmental Planning, The University of Waikato, Internet Report
- Comission of the European Community (CEC) (1976) Council directive of 8th December 1975 concerning the quality of bathing water (76/160/EEC). Official Journal of the European Community, L31/1, Brussels
- Congress of the United States of America (2000) Beaches environmental assessment and coastal health act of 2000. http://www.epa.gov/waterscience/beaches/rules/act.html
- De Groot RS, Wilson MA, Boumans RMJ (2002) A typology for the classification, description and valuation of ecosystem functions, goods and services. Ecological economics 41:393–408
- Deming WE (1986) Out of the crises. MIT Center for Advanced Engineering Study, MIT Press, Boston, USA 276 pp
- Diputació de Barcelona (2003a) Programa d'higiene i seguretat a les platges. Àrea de Salut Pública i Consum, Report
- Diputació de Barcelona (2003b) Manual d'Accessibilitat per a les platges del litoral de la província de Barcelona. Àrea de Salut Pública i Consum, Report
- Diputació de Barcelona (2005a) Marc legal del litoral de la província de Barcelona. Àrea de Salut Pública i Consum, Report
- Diputació de Barcelona (2005b) Manual de Gestió Integral del litoral. Àrea de Salut Pública i Consum, Report

- Elefsiniotis P, Wareham DG (2005) ISO 14001 environmental management standards: their relation to sustainability. Journal of Professional Issues in Engineering Education and Practice 131(3):208–212
- European Parliament and the Council (2001) Directive 2000/60/EC of the European parliament and of the council of 23 October 2000, establishing a framework for community action in the field of water policy. Official Journal L327 of 22.12.2001
- European Parliament and the Council (2006) Directive 2006/7/EC of the European parliament and of the council of 15 February 2006, concerning the management of bathing water quality and repealing directive 76/160/EEC. Official Journal L64 of 4.3.2006
- Eurosion (2004) Living with coastal erosion in Europe: sediment and space for sustainability. Service contract B4-3301/2001/1329175/MAR/B3. Coastal erosion-evaluation of the need for action. Directorate General Environment, European Comission
- James RJ (2000) The first step for environmental management of Australian beaches: establishing an effective policy framework. Coastal Management 28:149–160
- Jiménez JA, Van Koningsveld M (2002). Coastal state indicators. A bridge between science and costal management, Report
- Jiménez JA, Valdemoro HI, Sánchez-Arcilla A (2002) Estudio sobre la estabilidad de la margen izquierda del Tordera (T.m. Blanes, Girona) y la creación de accesos a la zona. Inf. Técnico, Laboratori d'Enginyeria Marítima, UPC, Barcelona
- Lamprecht JL (1997) ISO 14000. 1997. Directrices para la implantación de un sistema de gestión medioambiental. AENOR, Madrid
- Larson M, Kraus NC (1989) SBEACH. Report 1, empirical foundation and model development. Tech Report CERC-89-9. US Army Corps of Engineers, Vicksburg
- Leatherman SP (1997) Beach rating: a methodological approach. Journal of Coastal Research 13:253–258
- Martí C (2005) La transformació del paisatge litoral de la Costa Brava. Ph.D. Thesis. Universitat de Girona, Girona, 463 pp
- Marull J, Pino J, Carreras J, Ferré A, Cordobilla MJ, Llinàs J, Rodà F, Carrillo E, Ninot JM (2004) Primera proposta d'índex del valor del patrimoni natural de Catalunya (IVPN), una eina cartogràfica per a l'avaluació ambiental estratègica. Butlletí de la Institució Catalana d'Història Natural 72:115–138
- McLachlan A (1996) Physical factors in benthic ecology: effects of changing sand particle size on beach fauna. Marine Ecology-Progress Series 131:205–217
- Micallef A, Williams AT (2002) Theoretical strategy considerations for beach management. Ocean and Coastal Management 45:261–275
- Micallef A, Williams AT (2003) Application of function analysis to bathing areas in the Maltese Islands. Journal of Coastal Conservation 9:147–158
- Micallef A, Williams AT (2004) Application of a novel approach classification in the Maltese Islands. Ocean and Coastal Management 47:225–242
- MOP. Playas, modelos tipo y sugerencias para su ordenación (1970) Dirección General de Puertos y Señales Marítimas, Report
- Morgan R (1999a) A novel, user-based rating system for tourist beaches. Tourism management 20:393–410
- Morgan R (1999b) Preferences and priorities of recreational beach users in Wales, UK. Journal of Coastal Research 15:653–667
- Morgan R, Gatell E, Junyent R, Micallef A, Ozhan E, Williams AT (1996) Pilot studies of Mediterranean beach user perceptions. Proceedings of the international workshop on MED & Black Sea ICZM. November 2–5, 1996, Sarigerme, Turkey, pp 99–109
- Munda G, Nardo M (2003) On the methodological foundations of composite indicators used for ranking countries, Report
- Nardo M, Saisana M, Saltelli A, Tarantola S, Hoffman A, Giovannini E (2005). OECD statistics working paper. Handbook on constructing composite indicators: methodology and user guide



- Nelson C, Morgan R, Williams AT, Wood J (2000) Beach awards and management. Ocean and Coastal Management 43:87–98
- Organization for Economic Co-operation and Development (2008)
  Handbook on constructing composite indicators: methodology
  and user guide
- PAP (1997). Guidelines for carrying capacity assessment for tourism in Mediterranean coastal areas. Priority Actions Programme Regional Activity Centre, UNEP, Split, 51 pp
- Pickaver AH, Gilbert C, Breton F (2004) An indicator set to measure the progress in the implementation of integrated coastal zone management in Europe. Ocean and Coastal Management 47:449–462
- Plan Director para el Desarrollo Sostenible de la Costa (2005) Pliego de bases. Anexo Segundo
- Roca E, Villares M (2008) Public perception for evaluating beach quality in urban and semi-natural environments. Ocean and Coastal Management 51:314–329
- Roca E, Riera C, Villares M, Fraguell R, Junyent R (2008) A combined assessment of Beach occupancy and public perception of beach quality: a case study in the Costa Brava, Spain. Ocean and Coastal Management 51(12):839–846
- Saisana M, Tarantola S (2002) State of the art report on current methodologies and practices for composite indicator development. Joint Research Centre. European Commission. Institute for the Protection and Security of the Citizen. Technological and Economic Risk Management, Report
- Saisana M, Saltelli A, Tarantola S (2005) Uncertainty and sensitivity análisis techniques as tools for the quality assessment of composite indicators. Journal of the Royal Statistical Society A 168(2):839–846
- Sardá R (2001) Shoreline development on the Spanish Coast. In: Bodugen B, Turner RK (eds) Science and integrated coastal management. Dahlem University Press, Berlin, pp 149–165

- Sardá R, Fluvià M (1999) Tourist development in the Costa Brava (Girona, Spain): a quantification of pressures on the Coastal Environment. In: Salomons W, Turner RK, Lacerda L, Ramachandran S (eds) Perspectives on integrated coastal management. Springer Press, Berlin, pp 257–277
- Universidad de Cantabria (2002) Sistema de índices de valoración de la calidad del litoral de Cantabria. Fundación Marcelino Botín, Santander, pp 112–131
- Valdemoro H (2005) La influencia de la morfodinámica en los usos y recursos costeros. Ph.D. Thesis. Universitat Politècnica de Catalunya, Barcelona, 163 pp
- Valdemoro HI, Jiménez JA (2006) The influence of shoreline dynamics on the use and exploitation of Mediterranean tourist beaches. Coastal Management 34(4):405–423
- Williams AT, Morgan R (1995) Beach awards and rating systems. Shore and Beach 63:29–33
- Sardá R, Mora J, Ariza E, Ávila C, Jiménez JA. Decadal shifts in sand availability per beach user in the Costa Brava (Catalan Coast, Northwestern Mediterranean Sea). Tourism Management 30(2):158–168
- Yepes V (2002) Ordenación y gestión del territorio turístico. Las playas. In: Blanquer D (ed) Ordenación y gestión del territorio turístico. Tirant lo Blanch, Valencia, pp 549–579
- Yepes V, Cardona A (2000) Mantenimiento y explotación de las playas como soporte de la actividad turística. El plan de turismo litoral 1991–1999 de la comunidad valenciana. Agència Valenciana del Turisme-Generalitat Valenciana
- Yepes V, Sánchez I, Cardona A (2004) Criterios de diseño de aparcamientos y accesos a las playas. Equipamientos y servicios municipales 112:40–44 (Marzo-Abril)

